RESOLUTION NO. R2017-24

3

5

6

7

8

9

10

11 12

13 14

15

16 17

18

19

20

21 22

23

24

2526

27

A RESOLUTION OF WELLINGTON, FLORIDA'S COUNCIL, TO VACATE CERTAIN EASEMENTS WITHIN A PARCEL, KNOWN AS IRON SPRINGS FARMS; TO VACATE A 0.44 ACRE PORTION OF A 10-FOOT DRAINAGE AND UTILITY EASEMENT LOCATED AT 4035 130TH AVENUE SOUTH, MORE SPECIFICALLY DESCRIBED HEREIN: A 0.67 ACRE PORTION OF A 10-FOOT DRAINAGE AND UTILITY EASEMENT LOCATED AT 4107 130TH AVENUE SOUTH, MORE SPECIFICALLY DESCRIBED HEREIN: A 0.67 ACRE PORTION OF A 10-FOOT DRAINAGE AND UTILITY EASEMENT LOCATED AT 4179 130TH AVENUE SOUTH, MORE SPECIFICALLY DESCRIBED HEREIN; A 0.66 ACRE PORTION OF A 10-FOOT DRAINAGE AND UTILITY EASEMENT LOCATED AT 4219 130TH AVENUE SOUTH, MORE SPECIFICALLY DESCRIBED HEREIN; A 0.68 ACRE PORTION OF A 10-FOOT DRAINAGE AND UTILITY EASEMENT LOCATED AT 4280 SOUTH SHORE BOULEVARD, MORE SPECIFICALLY DESCRIBED HEREIN: A 0.68 ACRE PORTION OF A 10-FOOT DRAINAGE, UTILITY AND ROAD EASEMENT LOCATED AT 4220 SOUTH SHORE BOULEVARD. MORE SPECIFICALLY DESCRIBED HEREIN; A 0.61 ACRE PORTION OF A 20-FOOT INGRESS AND EGRESS ACCESS EASEMENT LOCATED AT 4280 SOUTH SHORE BOULEVARD, MORE SPECIFICALLY DESCRIBED HEREIN; AND A 0.21 ACRE PORTION OF A 15-FOOT INGRESS AND EGRESS ACCESS EASEMENT LOCATED AT 4220 SOUTH SHORE BOULEVARD. MORE SPECIFICALLY DESCRIBED HEREIN; PROVIDING AN EFFECTIVE DATE.

28 29 30

31

32

3334

35

3637

WHEREAS, Wellington's Council, as the governing body, pursuant to the authority vested in Chapter 54, Code of Ordinances, known as the Wellington Right-of-Way Abandonment Ordinance, has received a petition for the vacation / abandonment a total of six (6) utility and drainage easements and two (2) ingress/egress access easements that border the six (6) properties within Iron Spring Farms, a 69.17 acre property located on the southeast corner of South Shore Boulevard and 40th Street, hereinafter described as the "easements," and depicted on the Sketch and Description attached hereto as Exhibit 1; and

38 39 40

41

WHEREAS, the petition to vacate the said easements within the Iron Springs Farms property was submitted by Francisco Gonzalez, Esq., agent, on behalf of the owner of the subject properties, Meinse, LLC; and

42 43 44

WHEREAS, said petition substantially complies with the terms and conditions of the vacation as set forth in Chapter 54, Code of Ordinances.

45 46 47

NOW THEREFORE, BE IT RESOLVED BY WELLINGTON, FLORIDA'S COUNCIL, that:

48 49 50

Section 1: The foregoing recitals are hereby affirmed and ratified.

6 7

9 10 11

8

13 14 15

12

17 18 19

16

21 22 23

20

24 25 26

27

28

29 30 31

33 34 35

36 37

32

39 40

41 42

38

43 44

45

46 47

48 49

Section 2: The following easements are hereby vacated and closed, and the Council does hereby renounce and disclaim any right or interest of Wellington and the public, in the portion of the easements illustrated on the Sketch and Description attached hereto as Exhibit 1 and made part hereof:

- a. The 0.44 acre portion of a 10-foot Drainage and Utility Easement located at 4035 130th Avenue South as recorded in Official Record Book 2298, Page 1969 of Palm Beach County, Florida; and
- b. The 0.67 acre portion of a 10-foot Drainage and Utility Easement located at 4107 130th Avenue South as recorded in Official Record Book 2426, Page 363 of Palm Beach County, Florida; and
- c. The 0.67 acre portion of a 10-foot Drainage and Utility Easement located at 4179 130th Avenue South as recorded in Official Record Book 2298, Page 1960 of Palm Beach County, Florida; and
- d. The 0.66 acre portion of a 10-foot Drainage and Utility Easement located at 4219 130th avenue south as recorded in Official Record Book 2262, Page 942 of Palm Beach County, Florida; and
- e. The 0.68 acre portion of a 10-foot Drainage and Utility Easement located at 4280 South Shore Boulevard as recorded in Official Record Book 2298, Page 1957 of Palm Beach County, Florida; and
- f. The 0.68 acre portion of a 10-foot Drainage, Utility and Road Easement located at 4220 South Shore Boulevard as recorded in Official Record Book 4730, Page 1389 of Palm Beach County, Florida; and
- g. The 0.61 acre portion of a 20-foot Ingress and Egress Access Easement located at 4280 South Shore Boulevard as recorded in Official Record Book 17997, Page 1968 of Palm Beach County, Florida; and
- h. The 0.21 acre portion of a 15-foot Ingress and Egress Easement located at 4220 South Shore Boulevard as recorded in Official Record Book 5718, Page 77 and Official Record Book 17363, Page 1264 of Palm Beach County, Florida.
- Notice of the adoption of this Resolution shall be published Section 3: once in the Palm Beach Post within thirty (30) days of the date of adoption of this Resolution in accordance with Chapter 54, Code of Ordinances.
- **Section 4:** A certified copy of this Resolution shall be recorded in the public records in accordance with Chapter 54, Code of Ordinances.
- Section 5: The provisions of this Resolution shall become effective immediately upon adoption.

	termination of whether to approve the
petition, being a legislative determination	on, is final and binding and is not subject
to appeal or judicial review.	
PASSED AND ADOPTED THIS	27 th day of June, 2017
	-
ATTEST:	WELLINGTON, FLORIDA
BY:	BY:
Chevelle D. Nubin, Village Clerk	Anne Gerwig, Mayor
, 3	3, ,
APPROVED AS TO FORM AND	
RV∙	
	
Laurie Corieri, Village Attorney	
	petition, being a legislative determination to appeal or judicial review. PASSED AND ADOPTED THIS

Exhibit 1 Legal Descripition and Sketch of Easement to be Abandoned

EASEMENT ABANDONMENT 40TH STREET SOUTH FOREST HILL BLVD. SOUTH SHORE LAKE WORTH ROAD 4035 130TH AVE. SOUTH 40TH STREET SOUTH SEE SHEET 2 AVENUE SOUTH LOCATION MAP NOT TO SCALE 4107 130TH AVE. SOUTH SEE SHEET 3 30TH 20 4220 SOUTH SHORE BLVD. 4179 130TH AVF. SOUTH BL SEE SHEET 7 & 9 SEE SHEET 4 SHORE 4280 SOUTH SHORE BLVD. 4219 130TH AVE. SOUTH SOUTH SEE SHEET 6 & 8 SEE SHEET 5

KEY MAP

CERTIFICATION:

I HEREBY CERTIFY THAT THE ATTACHED DESCRIPTION SKETCHES OF THE HEREON DESCRIBED PROPERTY ARE TRUE AND CORRECT TO THE BEST OF MY KNOWLEDGE AND BELIEF. I FURTHER CERTIFY THAT THESE DESCRIPTION SKETCHES ARE IN COMPLIANCE WITH THE STANDARDS OF PRACTICE AS SET FORTH BY THE FLORIDA BOARD OF PROFESSIONAL SURVEYORS AND MAPPERS IN CHAPTER 5J-17-05, FLORIDA ADMINISTRATIVE CODE PURSUANT TO SECTION 472.027 FLORIDA STATUTES.

NOT VALID WITHOUT THE SIGNATURE AND ORIGINAL RAISED SEAL OF A FLORIDA LICENSED SURVEYOR AND MAPPER SEXTON ENGINEERING ASSOCIATES INC.
110 PONCE DE LEON ST., SUITE 100
ROYAL PALM BEACH, FLORIDA 33411
L.B. NO. 6837

MICHAEL D. BONIN

PROFESSIONAL SURVEYOR AND MAPPER

NO. 4396, STATE OF FLORIDA

MEINSE LLC PROPERTIES
EASEMENT ABANDONMENT

SEXTON ENGINEERING ASSOCIATES, INC

CONSULTING ENGINEERS AND SURVEYORS

110 PONCE DE LEON STREET, SUITE 100

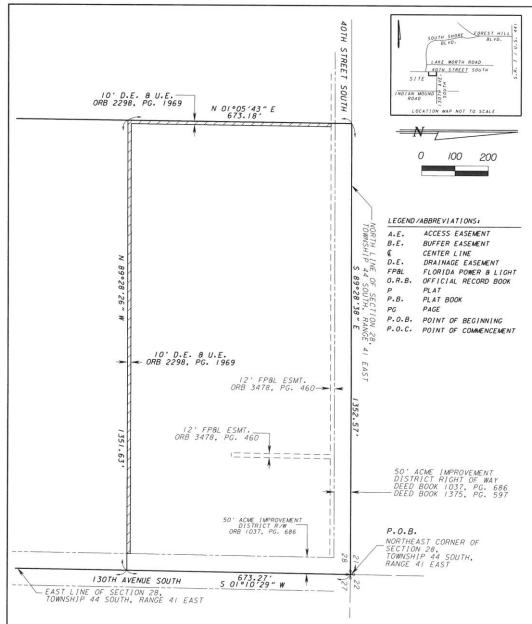
ROYAL PALM BEACH, FLORIDA 33411

PHONE 561-792-3122 FAX 561-792-3168

FL. REGISTRATIONS: LB000683T, EB 0007864

KEY SHEET AND CERTIFICATION

PROJ. NO.	1719	DATE 05/01/2017
SCALE	N/A	SHEET OF 9



- 1. SEE SURVEY BY SEXTON ENGINEERING ASSOC. INC, 4035, 4107, 4179 AND 4219. 130TH AVE, SOUTH WELLINGTON , FLORIDA PROJ. NO. 1719, DATED 07/08/2016.
- 2. SEE SURVEY BY SEXTON ENGINEERING ASSOC. INC. 4220 AND 4280, SOUTH SHORE BLVD. WELLINGTON, FLORIDA PROJ. NO. 1719, DATED 07/14/2016.
- 3. BEARINGS SHOWN HEREON ARE BASED ON THE EAST LINE OF SECTION 28, TOWNSHIP 44 SOUTH, RANGE 41 EAST WHICH BEARS NORTH 01°10'29" EAST, ALL BEARINGS ARE RELATIVE THERETO.

LEGAL DESCRIPTION:

AN EASEMENT FOR DRAINAGE AND UTILITIES OVER THE SOUTH 10 FEET AND THE WEST 10 FEET THEREOF THAT PART OF SECTIONS 28, TOWNSHIP 44 SOUTH, RANGE 41 EAST, PALM BEACH COUNTY, FLORIDA, MORE PARTICULARLY DESCRIBED AS FOLLOWS:

BEGINNING AT THE NORTHEAST CORNER OF SAID SECTION 28; THENCE SOUTH 01°10'29" WEST, ALONG THE EAST LINE OF SAID SECTION, A DISTANCE OF 673.27 FEET; THENCE NORTH 89°28'26" WEST, A DISTANCE OF 1351.63 FEET; THENCE NORTH 010'05'43" EAST, A DISTANCE OF 673.18 FEET, TO THE NORTH LINE OF SAID SECTION 28; THENCE SOUTH 89°28'38" EAST, ALONG THE NORTH LINE OF SAID SECTION, A DISTANCE OF 135.25 FEET TO THE POINT OF BEGINNING, AS RECORDED IN OFFICIAL RECORD BOOK 2298, PG. 1969 PUBLIC RECORDS OF PALM BEACH COUNTY, FLORIDA.

LESS THE EAST 50 FEET AND THE NORTH 50 FEET THEREOF BEING THE ACME IMPROVEMENT DISTRICT RIGHT-OF-WAY, AS RECORDED THE PUBLIC RECORDS OF PALM BEACH COUNTY.

MEINSE LLC 4035 130TH AVENUE SOUTH WELLINGTON, FLORIDA S SEXTON ENGINEERING ASSOCIATES, INC

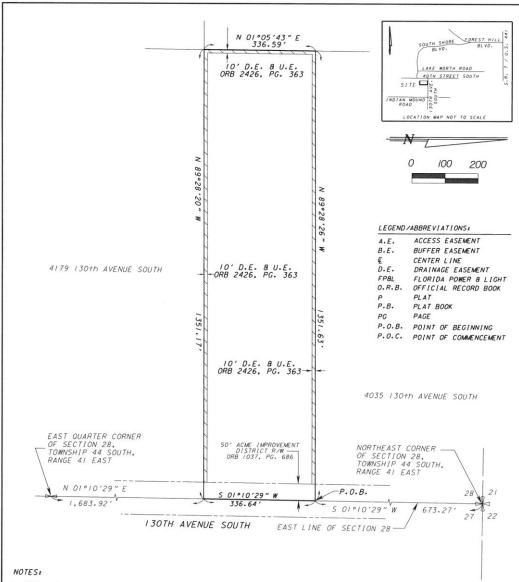
CONSULTING ENGINEERS AND SURVEYORS

NO POICE DE LEON STREET, SUITE TO

ROTAL PAUN BEACH, FURRIDA 35411

PROBE 567-72-322 FAS 578-368

FL. REGISTRATONS LIDODOBST, EB 0007864



- 1. SEE SURVEY BY SEXTON ENGINEERING ASSOC. INC. 4035, 4107, 4179 AND 4219, 130TH AVE. SOUTH WELLINGTON. FLORIDA PROJ. NO. 1719, DATED 07/08/2016..
- 2. BEARINGS SHOWN HEREON ARE BASED ON THE EAST LINE OF SECTION 28, TOWNSHIP 44 SOUTH, RANGE 41 EAST WHICH BEARS NORTH 01°10'29" EAST, ALL BEARINGS ARE RELATIVE THERETO.

LEGAL DESCRIPTION:

AN EASEMENT FOR DRAINAGE AND UTILITIES OVER THE NORTH 10 FEET, THE WEST 10 FEET, AND THE SOUTH 10 FEET OF THAT PART OF SECTION 28, TOWNSHIP 44 SOUTH, RANGE 41 EAST, PALM BEACH COUNTY, FLORIDA, MORE PARTICULARLY DESCRIBED AS FOLLOWS:

BEGINNING AT A POINT IN THE EAST LINE OF SAID SECTION 28, 673.27 FEET SOUTH OF THE NORTHEAST CORNER; THENCE SOUTH OI°10'29" WEST ALONG THE SAID EAST LINE OF SAID SECTION 28, A DISTANCE OF 336.64 FEET; THENCE NORTH 89°28'20" WEST A DISTANCE OF 1351.17 FEET; THENCE NORTH 01°05'43" EAST A DISTANCE OF 336.59 FEET; THENCE SOUTH 89°28'26" EAST A DISTANCE OF 1351.63 FEET TO THE POINT OF BEGINNING AS RECORDED IN OFFICIAL RECORDS OF PALM BEACH COUNTY, FLORIDA, BOOK 2426, PAGE 363.

LESS THE EAST 50 FEET FOR ACME IMPROVEMENT DISTRICT RIGHT-OF-WAY.

MEINSE LLC 4107 130TH AVENUE SOUTH WELLINGTON, FLORIDA SEXTON ENGINEERING ASSOCIATES, INC.

CONSULTING ENGINEERS AND SURVEYORS

10 POWCE DE LEON STREET, SUITE DO

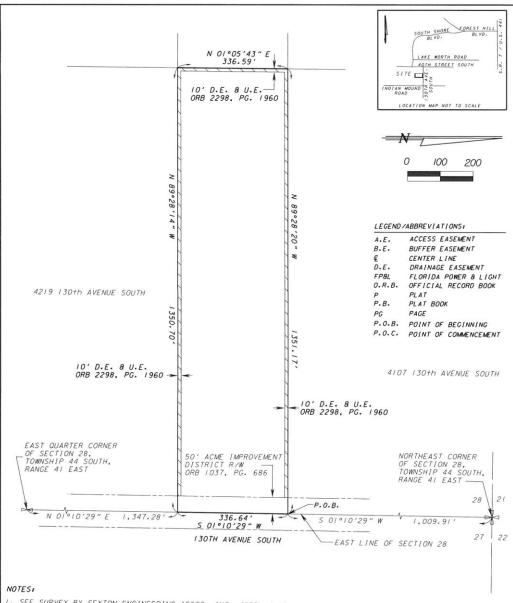
POWL PALM BEACH, FLORIDA 3341

PHONE 56-1782-1922 FAX 561-792-1988

FL. REDSTRATOWS: LEODOGAST, EB DODTSEA

EASEMENT ABANDONMENT SKETCH

PROJ. NO. 1719 OATE 05/01/2017
SCALE 1*=200' SMEET 3 OF 9



- 1. SEE SURVEY BY SEXTON ENGINEERING ASSOC. INC. 4035, 4107, 4179 AND 4219, 130TH AVE. SOUTH WELLINGTON, FLORIDA PROJ. NO. 1719, DATED 07/08/2016.
- BEARINGS SHOWN HEREON ARE BASED ON THE EAST LINE OF SECTION 28. TOWNSHIP 44 SOUTH, RANGE 41 EAST WHICH BEARS NORTH 01°10'29" EAST, ALL BEARINGS ARE RELATIVE THERETO.

LEGAL DESCRIPTION:

AN EASEMENT FOR DRAINAGE AND UTILITIES OVER THE SOUTH 10 FEET, THE WEST 10 FEET AND THE NORTH 10 FEET OF THAT PART OF SECTION 28, TOWNSHIP 44 SOUTH, RANGE 41 EAST, PALM BEACH COUNTY FLORIDA, MORE PARTICULARLY DESCRIBED AS FOLLOWS:

BEGINNING AT A POINT ON THE EAST LINE OF SECTION 28, 1009.91 FEET SOUTH OF THE NORTHEAST CORNER OF SAID SECTION 28, THENCE SOUTH 01°0'0'29" WEST, ALONG SAID EAST LINE OF SAID SECTION 28, A DISTANCE OF 336.64 FEET; THENCE NORTH 89°28'14" WEST A DISTANCE OF 1350.70 FEET; THENCE NORTH 01°05'43" EAST A DISTANCE OF 336.59 FEET; THENCE SOUTH 89°28'20" EAST, A DISTANCE OF 1351.17 FEET TO THE POINT OF BEGINNING AS RECORDED IN ORB. 2298 AT PAGE 1960 OF THE PUBLIC RECORDS OF PALM BEACH COUNTY,

LESS THE EAST 50 FEET THEREOF BEING THE ACME IMPROVEMENT DISTRICT RIGHT-OF-WAY AS RECORDED IN DEED BOOK 1037 AT PAGE 686 OF THE PUBLIC RECORDS OF PALM BEACH COUNTY.

MEINSE LLC 4179 130TH AVENUE SOUTH WELLINGTON, FLORIDA SEXTON ENGINEERING ASSOCIATES, INC

CONSULTING ENGINEERS AND SURVEYORS

NO POICE DE LEON STREET, SUITE NO

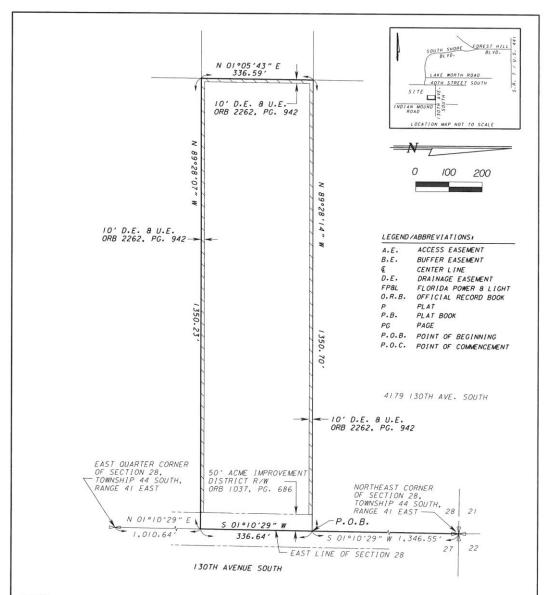
ROPAL PAUN BEACH, FLORIDA 3541

PHONE 56-1982-3022 FAX 561-792-306

FL. REDSTRATOR'S LIDODOBSY, EB DODOBSY

EASEMENT ABANDONMENT SKETCH

PROJ. NO. 1719 DATE 05/01/2017 SCALE 1*=200' SHEET 4 OF 9



- 1. SEE SURVEY BY SEXTON ENGINEERING ASSOC. INC 4220 AND 4280, SOUTH SHORE BLVD. WELLINGTON, FLORIDA PROJ. NO. 1719, DATED 07/14/2016.
- 2. BEARINGS SHOWN HEREON ARE BASED ON THE EAST LINE OF SECTION 28, TOWNSHIP 44 SOUTH, RANGE 41 EAST WHICH BEARS NORTH 01°10'29" EAST, ALL BEARINGS ARE RELATIVE THERETO.

LEGAL DESCRIPTION:

AN EASEMENT FOR DRAINAGE AND UTILITIES ALONG THE NORTH 10 FEET, THE WEST 10 FEET AND THE SOUTH 10 FEET OF THAT PART OF SECTION 28, TOWNSHIP 44 SOUTH, RANGE 41 EAST, PALM BEACH COUNTY, FLORIDA, MORE PARTICULARLY DESCRIBED AS FOLLOWS:

BEGINNING AT A POINT ON THE EAST LINE OF SAID SECTION 28, 1346.55 FEET SOUTH OF THE NORTHEAST CORNER OF SAID SECTION 28, THENCE SOUTH 01°10'29" WEST ALONG SAID EAST LINE OF SAID SECTION 28, A DISTANCE OF 336.64 FEET; THENCE NORTH 01°05'43" EAST A DISTANCE OF 1350.73 FEET; THENCE NORTH 01°05'43" EAST A DISTANCE OF 336.59 FEET; THENCE SOUTH 89° 28'14" EAST A DISTANCE OF 1350.70 FEET TO THE POINT OF BEGINNING AS RECORDED IN ORB. 2262, PAGE 942 OF THE OFFICIAL RECORDS OF PALM BEACH COUNTY. FLORIDA.

LESS THE EAST 50 FEET THEREOF BEING THE ACME IMPROVEMENT DISTRICT RIGHT-OF-WAY AS RECORDED IN DEED BOOK 1037 AT PAGE 686 OF THE PUBLIC RECORDS OF PALM BEACH COUNTY.

MEINSE LLC 4219 130TH AVENUE SOUTH WELLINGTON, FLORIDA SEXTON ENGINEERING ASSOCIATES, INC

COMSULTING ENGINEERS AND SURVEYORS

NO POWCE DE LEON STREET, SUITE DO

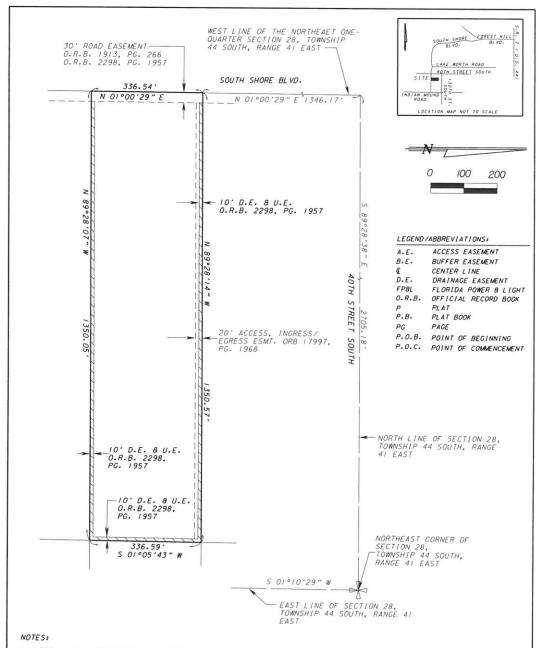
ROTAL PALM BEACH, FLORIDA 33411

PHONE 56-782-352 FAX 56-732-358

FL. REDSTRATEMS: IMBOORST, EB DOOT864

EASEMENT
ABANDONMENT SKETCH

arg | ONTE | OS/101/2007
| P=200' | SEET | 5 or 9



- 1. SEE SURVEY BY SEXTON ENGINEERING ASSOC. INC 4035, 4107, 4179 AND 4219, 130TH AVE. SOUTH, WELLINGTON, FLORIDA PROJ. NO. 1719, DATED 07/08/2016.
- 2. SEE SURVEY BY SEXTON ENGINEERING ASSOC. INC 4220 AND 4280, SOUTH SHORE BLVD. WELLINGTON, FLORIDA PROJ. NO. 1719, DATED 07/14/2016.
- 2. BEARINGS SHOWN HEREON ARE BASED ON THE EAST LINE OF SECTION 28, TOWNSHIP 44 SOUTH, RANGE 41 EAST WHICH BEARS NORTH 01°10'29" EAST, ALL BEARINGS ARE RELATIVE THERETO.

LEGAL DESCRIPTION

AN EASEMENT FOR DRAINAGE AND UTILITIES OVER THE NORTH 10 FEET THE EAST 10 FEET, AND THE SOUTH 10 FEET OF THE NORTH ONE-HALF (N 1/2) OF THE SOUTHWEST ONE-OUARTER (SW 1/4) OF THE NORTHEAST ONE-OUARTER (NE 1/4) OF SECTION 28, TOWNSHIP 44 SOUTH, RANGE 41 EAST, AS RECORDED IN OFFICIAL RECORD BOOK 2298, PAGE 1957, OFFICIAL RECORDS OF PALM BEACH COUNTY FLORIDA.

LESS THE WEST 30 FEET FOR ACME IMPROVEMENT DISTRICT RIGHT-OF-WAY AS RECORDED IN O.R.B. 1913, PG. 266 AND O.R.B. 2298, PG. 1957, PUBLIC RECORDS OF PALM BEACH COUNTY, FLORIDA.

MEINSE LLC 4280 SOUTH SHORE BOULEVARD WELLINGTON, FLORIDA SEXTON ENGINEERING ASSOCIATES, INC

COMSULTING ENGINEERS AND SURVEYORS

NO POICE DE LEON STREET, SUITE DO

ROPAL PAUM BEACH, FLORIDA 33HI

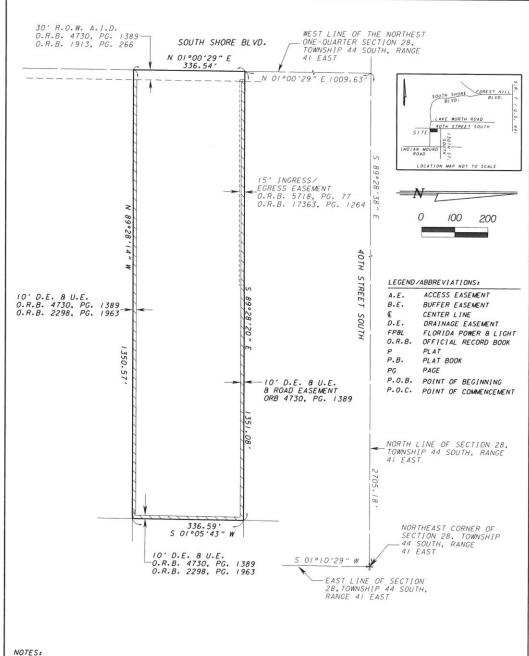
PHONE 50-772-322 FAS 50-772-358

FL. REGISTRATIONS: LB0008837, EB 0007864

EASEMENT ABANDONMENT SKETCH

PROJ. NO. 1719 DATE 05/01/2017

SCALE 1*=200' SHEET 6 OF 9



- 1. SEE SURVEY BY SEXTON ENGINEERING ASSOC. INC 4035, 4107, 4179 AND 4219, 130TH AVE. SOUTH, WELLINGTON, FLORIDA PROJ. NO. 1719, DATED 07/08/2016.
- 2. SEE SURVEY BY SEXTON ENGINEERING ASSOC. INC 4220 AND 4280, SOUTH SHORE BLVD, WELLINGTON, FLORIDA PROJ. NO. 1719, DATED 07/14/2016.
- 2. BEARINGS SHOWN HEREON ARE BASED ON THE EAST LINE OF SECTION 28, TOWNSHIP 44 SOUTH, RANGE 41 EAST WHICH BEARS NORTH DI°10'29" EAST, ALL BEARINGS ARE RELATIVE THERETO.

LEGAL DESCRIPTION

AN EASEMENT FOR DRAINAGE AND UTILITIES OVER THE NORTH 10 FEET. THE EAST 10 FEET. AND THE SOUTH 10 FEET OF THE SOUTH ONE-HALF (S 1/2) OF THE SOUTH ONE-HALF (S 1/2) OF THE NORTHWEST ONE-QUARTER (NW 1/4) OF THE NORTHEAST ONE-QUARTER (NE 1/4) OF SECTION 28. TOWNSHIP 44 SOUTH. RANGE 41 EAST. AS RECORDED IN OFFICIAL RECORD BOOK 2298, PAGE 1963, OFFICIAL RECORDS OF PALM BEACH COUNTY, FLORIDA.

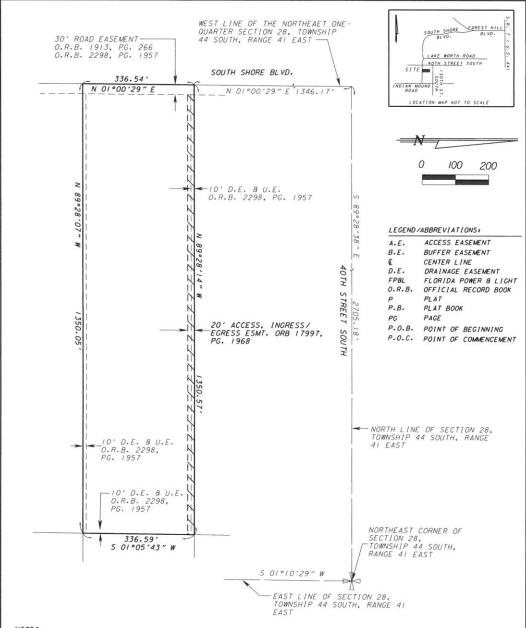
LESS THE WEST 30 FEET FOR ACME IMPROVEMENT DISTRICT RIGHT-OF-WAY AS RECORDED IN O.R.B. 4730, PG. 1389 AND O.R.B. 1913, PG. 266, PUBLIC RECORDS OF PALM BEACH COUNTY, FLORIDA.

MEINSE LLC 4220 SOUTH SHORE BOULEVARD WELLINGTON, FLORIDA

SEXTON ENGINEERING ASSOCIATES, INC CONSULTING ENGINEERS AND SURVEYORS IIO PONCE DE LEON STREET, SUITE 100 ROTAL PALM BEACH, FLORIDA 33411 PHONE 561-792-3122 FAX 561-792-3168 FL. REGISTRATIONS; LBOOO6837, EB 000786

EASEMENT ABANDONMENT SKETCH

DATE 05/01/2017 SHEET 7 OF 9



- 1. SEE SURVEY BY SEXTON ENGINEERING ASSOC. INC 4035, 4107, 4179 AND 4219, 130TH AVE. SOUTH, WELLINGTON, FLORIDA PROJ. NO. 1719, DATED 07/08/2016.
- 2. SEE SURVEY BY SEXTON ENGINEERING ASSOC. INC 4220 AND 4280, SOUTH SHORE BLVD. WELLINGTON, FLORIDA PROJ. NO. 1719, DATED 07/14/2016.
- 2. BEARINGS SHOWN HEREON ARE BASED ON THE EAST LINE OF SECTION 28, TOWNSHIP 44 SOUTH, RANGE 41 EAST WHICH BEARS NORTH 01°10'29" EAST, ALL BEARINGS ARE RELATIVE THERETO.

LEGAL DESCRIPTION

A NON -EXCLUSIVE EASEMENT FOR ACCESS, INGRESS AND EGRESS FOR PEDESTRIAN AND VEHICULAR TRAFFIC OVER, THROUGH AND ACROSS THE NORTH 20 FEET OF THE NORTH ONE-HALF (N 1/2) OF THE NORTH ONE-HALF (N 1/2) OF THE SOUTHWEST ONE-OUARTER (SW 1/4) OF THE NORTHEAST ONE-OUARTER (NE 1/4) OF SECTION 28, TOWNSHIP 44 SOUTH, RANGE 41 EAST, PALM BEACH COUNTY FLORIDA.

LESS THE WEST 30 FEET FOR ACME IMPROVEMENT DISTRICT RIGHT-OF-WAY AS RECORDED IN O.R.B. 1913, PG. 266 AND O.R.B. 2298, PG. 1957, PUBLIC RECORDS OF PALM BEACH COUNTY, FLORIDA.

AS RECORDED IN OFFICIAL RECORD BOOK 17997, PAGE 1968, OFFICIAL RECORDS OF PALM BEACH COUNTY FLORIDA.

MEINSE LLC 4280 SOUTH SHORE BOULEVARD WELLINGTON, FLORIDA SEXTON ENGINEERING ASSOCIATES, INC

CONSULTING ENGINEERS AND SURVEYORS

NO PONCE DE LEON STREET, SUITE NO

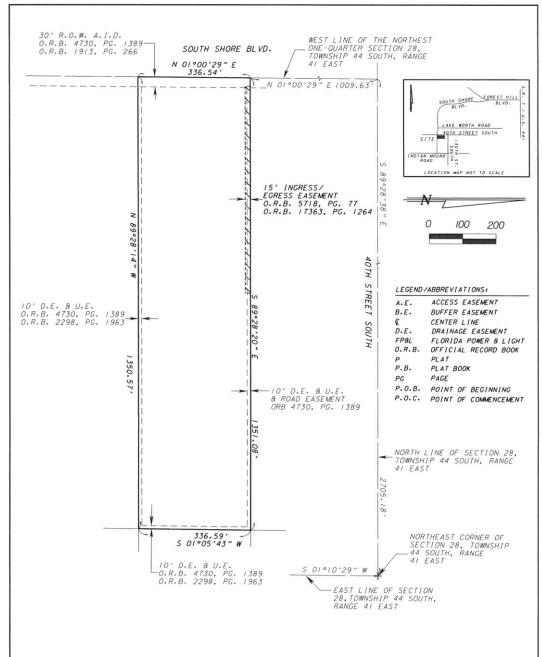
ROTAL PALM BEACH, FLORIDA 33411

PRIME 56-728-322 FAS 56-729-366

FLIREOSTRATIONS LEGOOGEST, EB DOOTBEA

EASEMENT ABANDONMENT SKETCH

PROJ. NO. 1719 DATE 05/01/2017 SCALE 1*=200' SHEET 8 0F 9



- SEE SURVEY BY SEXTON ENGINEERING ASSOC. INC 4035, 4107, 4179 AND 4219, 130TH AVE. SOUTH, WELLINGTON, FLORIDA PROJ. NO. 1719, DATED 07/08/2016.
- 2. SEE SURVEY BY SEXTON ENGINEERING ASSOC. INC 4220 AND 4280, SOUTH SHORE BLVD. WELLINGTON, FLORIDA PROJ. NO. 1719, DATED 07/14/2016.
- 2. BEARINGS SHOWN HEREON ARE BASED ON THE EAST LINE OF SECTION 28, TOWNSHIP 44 SOUTH, RANGE 41 EAST WHICH BEARS NORTH 01°10'29" EAST, ALL BEARINGS ARE RELATIVE THERETO.

LEGAL DESCRIPTION

A NON -EXCLUSIVE INGRESS AND EGRESS EASEMENT MORE PARTICULARLY DESCRIBED AS FOLLOWS:

THE EAST 618.30 FEET OF THE WEST 643.30 FEET OF THE NORTH 15 FEET OF THE SOUTH ONE-HALF (S 1/2) OF THE SOUTH ONE-HALF (S 1/2) OF THE NORTHWEST ONE-OUARTER (NW 1/4) OF THE NORTHEAST ONE-OUARTER (NW 1/4) OF SECTION 28, TOWNSHIP 44 SOUTH, RANGE 41 EAST, PALM BEACH COUNTY, FLORIDA.

AS RECORDED IN OFFICIAL RECORD BOOK 17363, PAGE 1264, OFFICIAL RECORDS OF PALM BEACH COUNTY, FLORIDA.

MEINSE LLC 4220 SOUTH SHORE BOULEVARD WELLINGTON, FLORIDA S SEXTON ENGINEERING ASSOCIATES, INC

CONSULTING ENGINEERS AND SURVEYORS

IO POICE DE LEON STREET, SUITE 100

ROTAL PAUN BEACH, FURION, 35HI

PHONE 55-72-322 FA 50-722-328

FL. REGISTRATONS/LB0000837, EB 0007864

EASEMENT ABANDONMENT SKETCH

PROL NO. 1719 DATE 05/01/2017
SCALE 1*=200* SMEET 9 OF 9